

# The Salinity Signal of the Shelf/Deep-Ocean Exchanges in the Southwestern Atlantic Region: Numerical Simulations



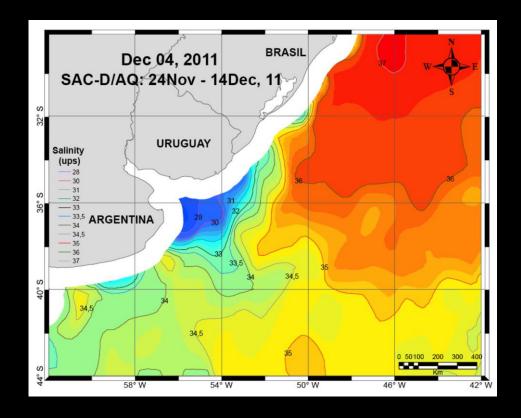
R. Matano, V. Combes, E. Palma, R. Guerrero, H. Fenco, T. Strub

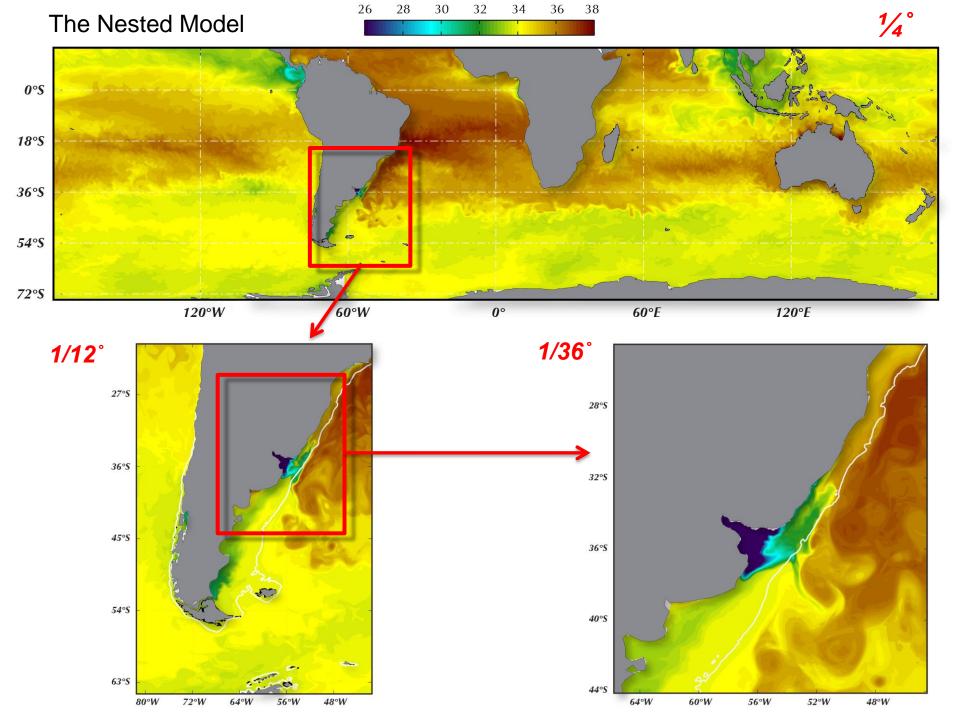
A. R. Piola R., Y. Chao, M. Saraceno

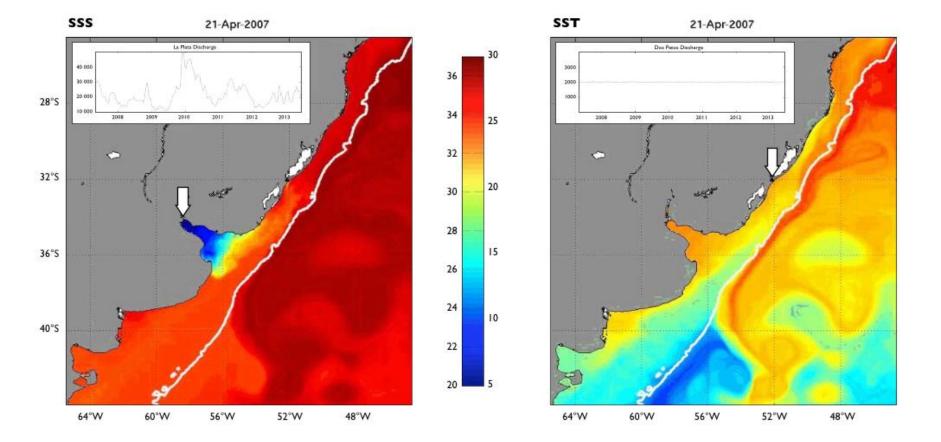
#### Model

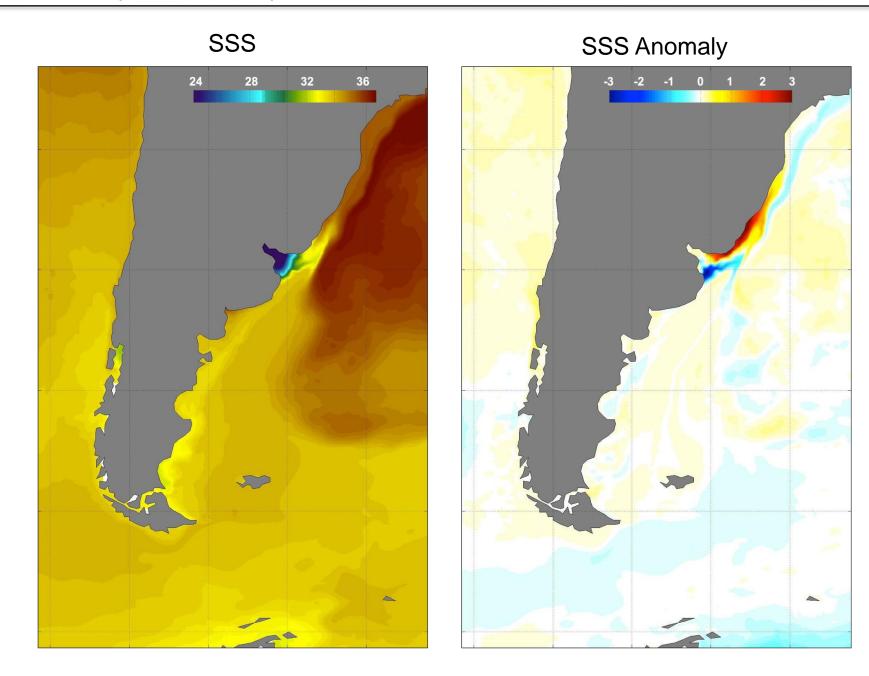
## 32°S 36°S 40°S 64°W 60°W 56°W 52°W

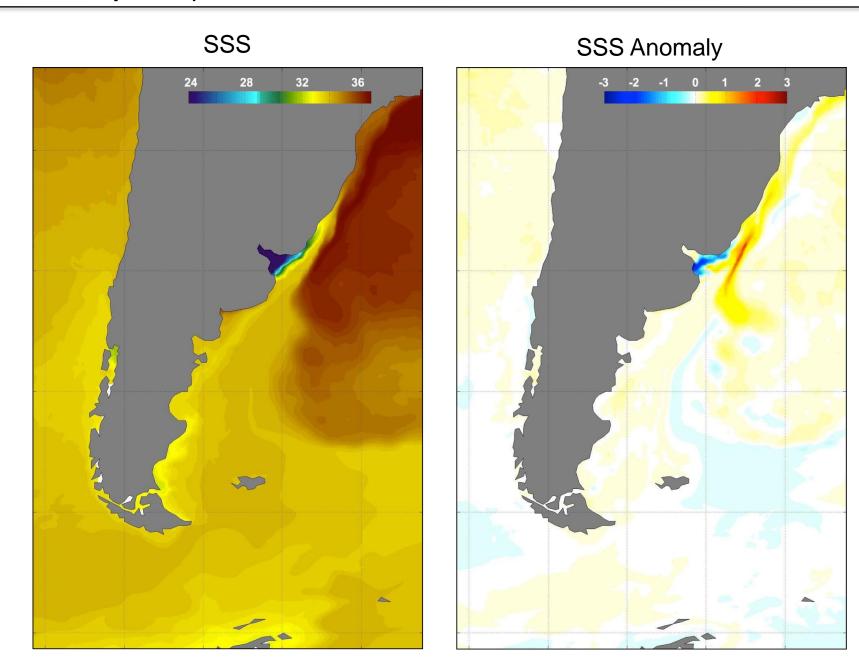
#### **Aquarius**

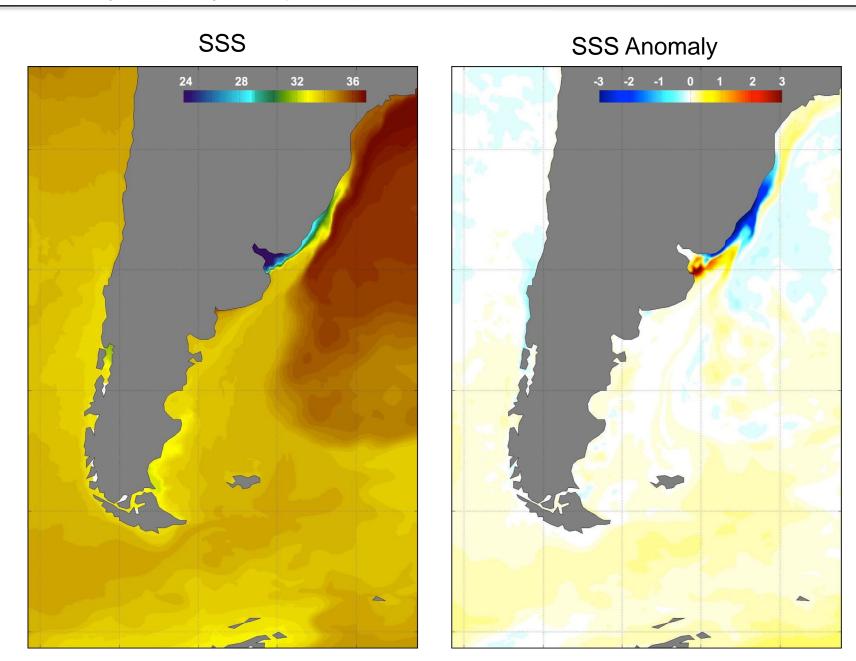


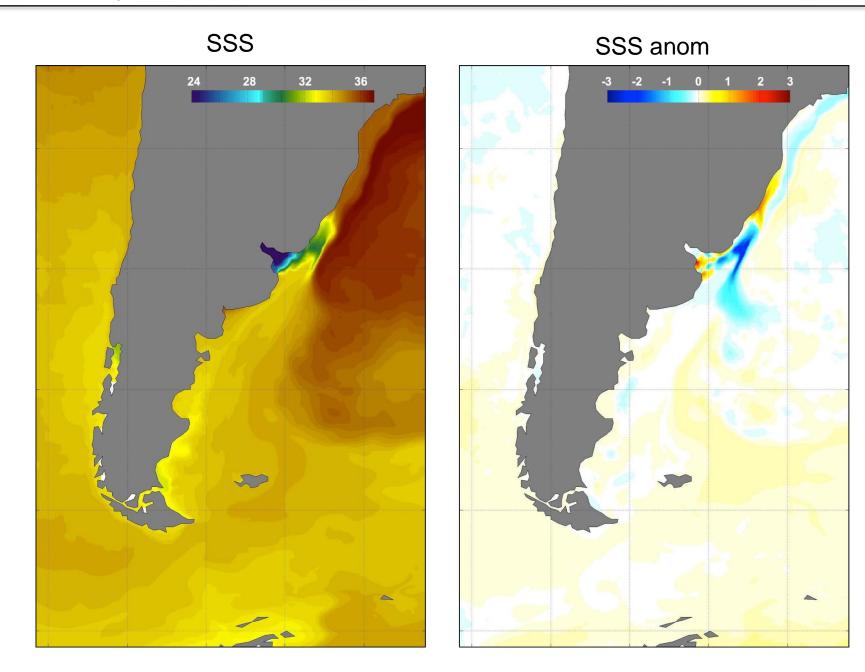


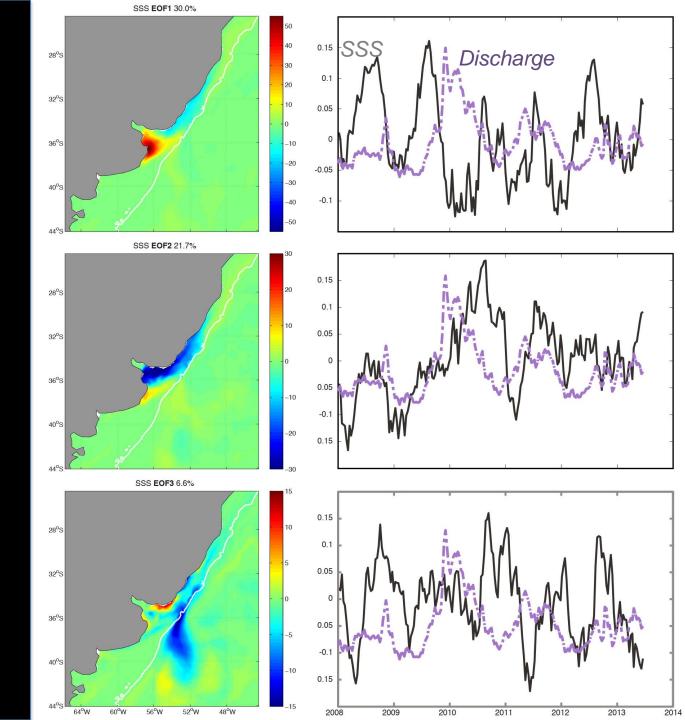




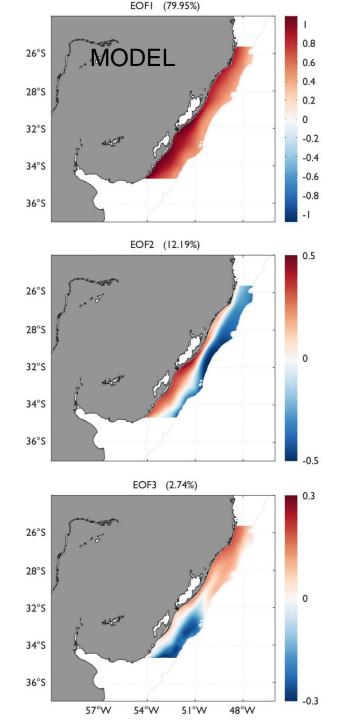








SSS — EOFs



MODEL/AVISO

EUF 1 49./1%

EOF2 11.40%

SLA EOF3 5.38%

**AVISO** 

Saraceno et al. (2013)

26°S

28°S

30°S

32°S

34°S

36°S

26°S

28°S

30°S

32°S

34°S

36°S

26°S

28°S

30°S

32°S

34°S

36°S

60°W

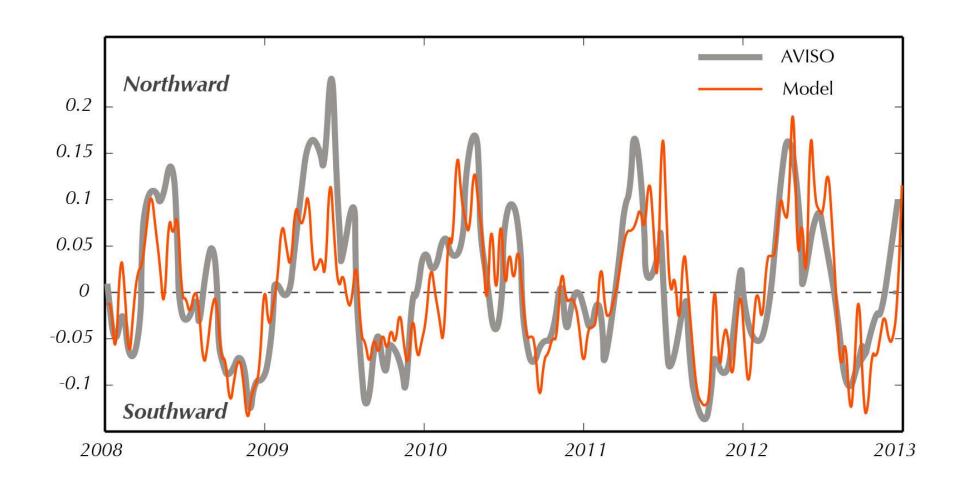
57°W

54°W

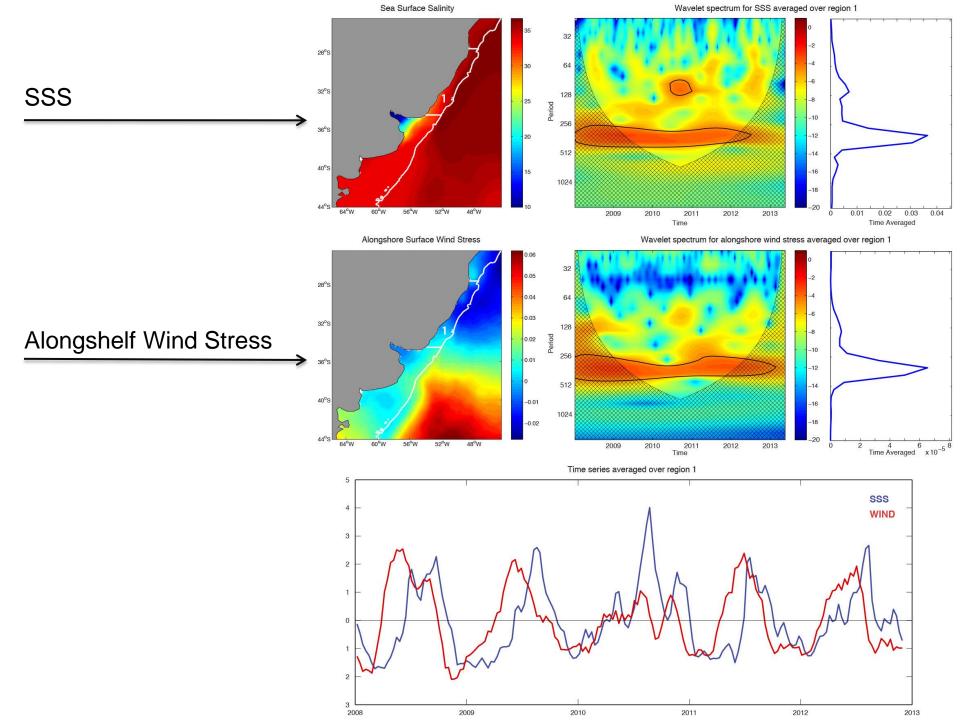
51°W

48°W

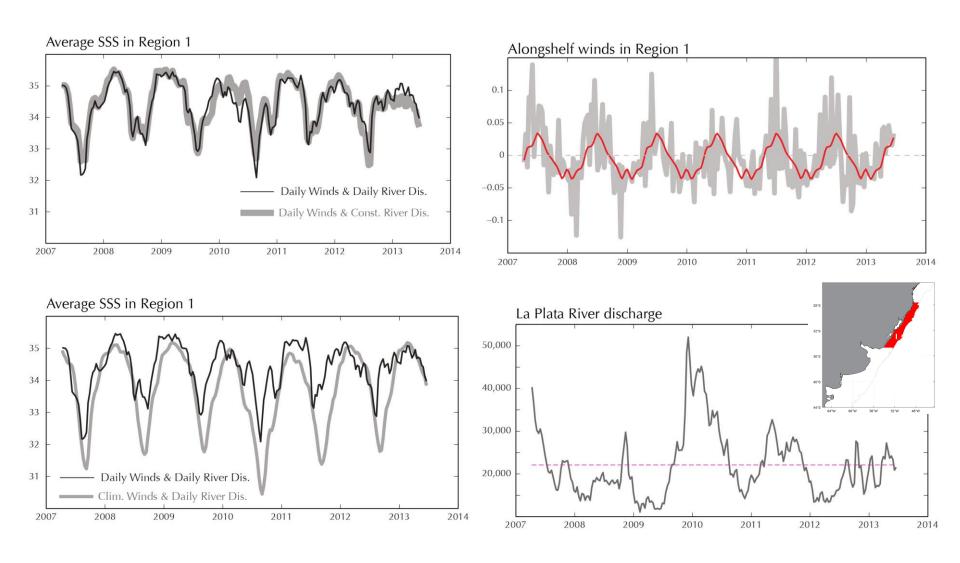
#### First EOFs of SSHs



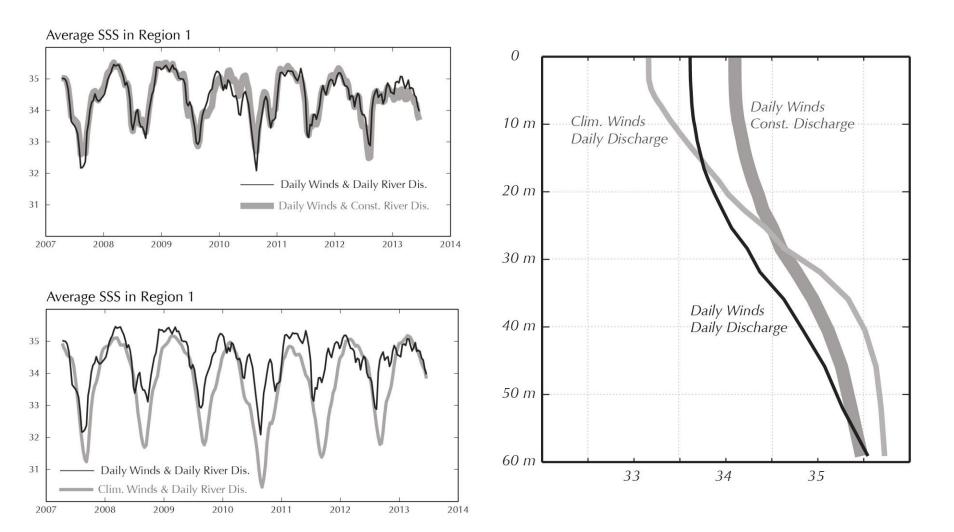
## What Drives the SSS signal?



#### What drives the SSS in Region 1: Wind or River Discharge?

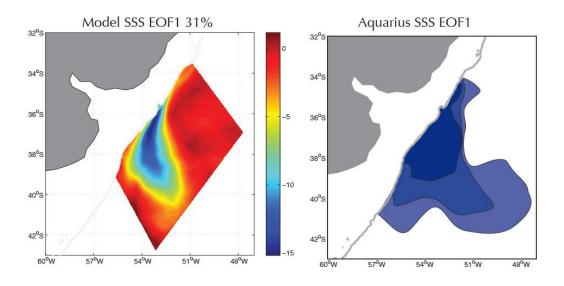


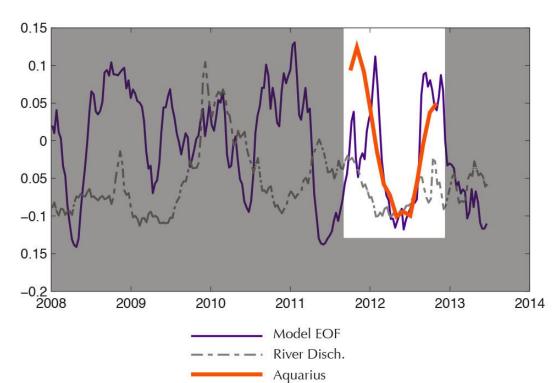
#### What drives the SSS in Region 1: Wind or River Discharge?



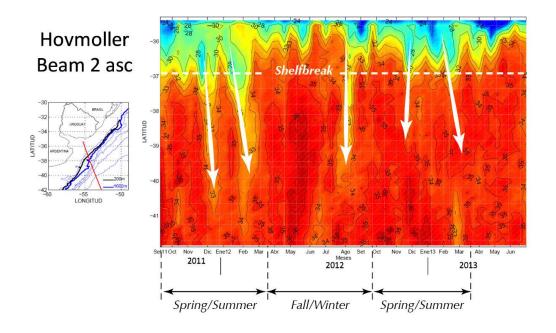
## What happens offshore?

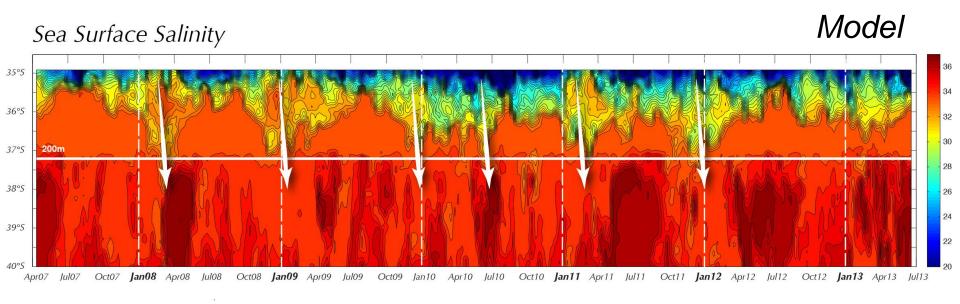
## Model/Aquarius



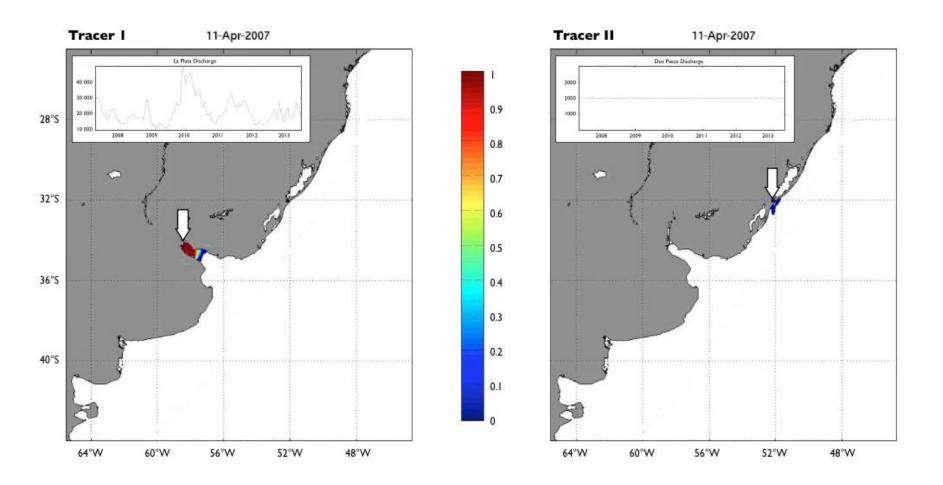


Aquarius (Guerrero & Fenco)





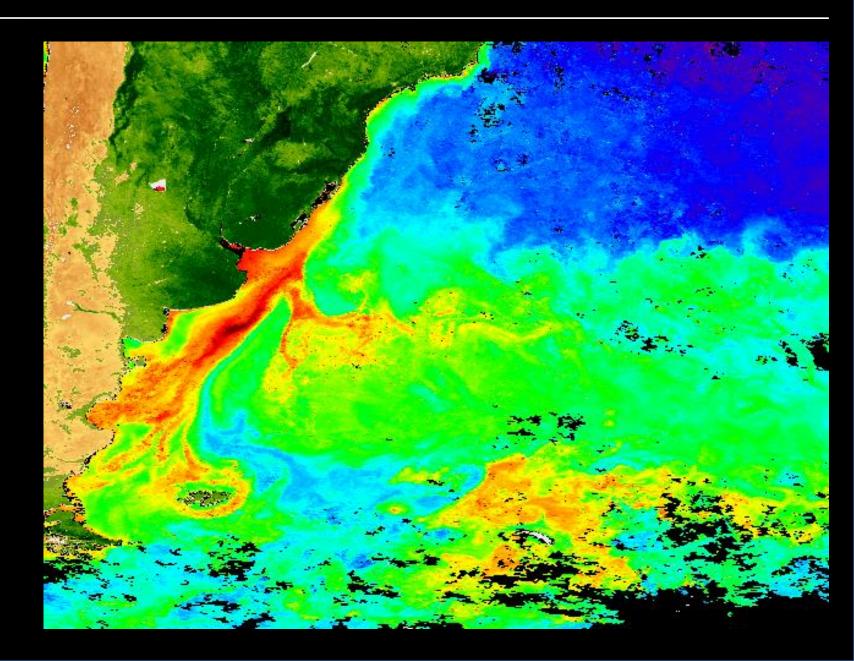
### Tracer Experiments

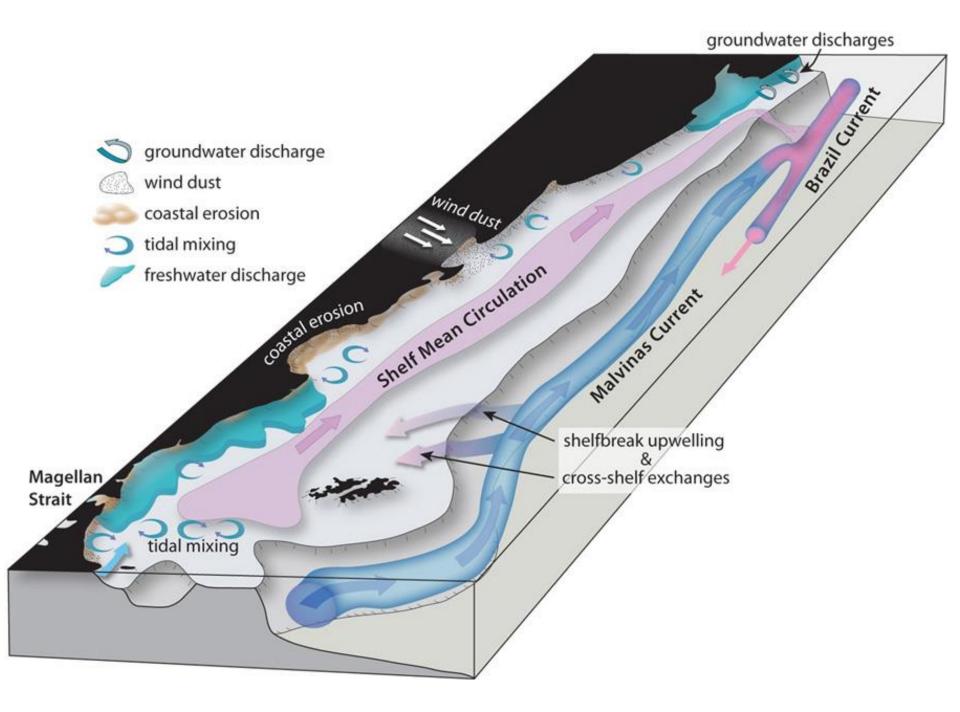


The La Plata River is a cute signal but....

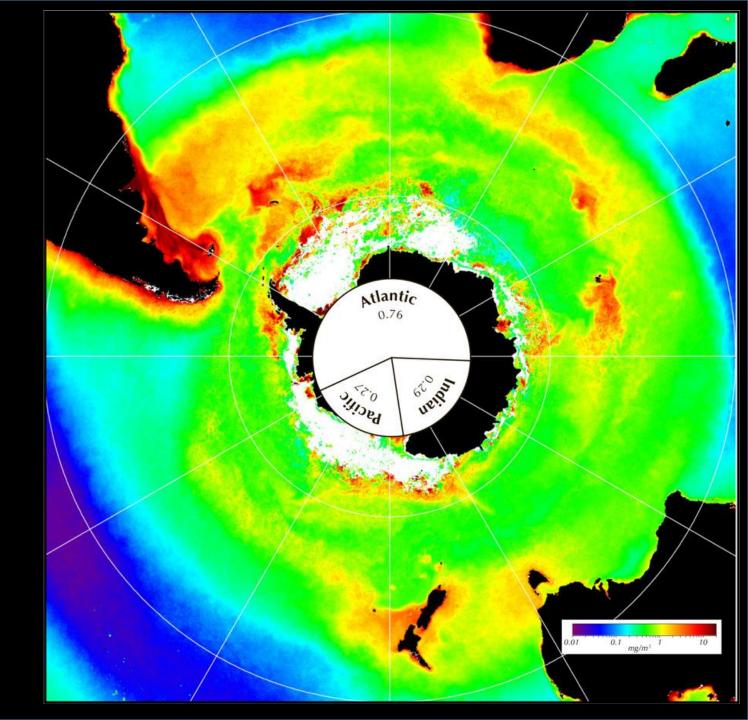
So what?

### The Context





### The Context



The La Plata River is **NOT ONLY** a cute signal but....

It is also an important signal